

## MEA monitoring programmes that SEEA EA can support

National Institute of Statistics and Geography (INEGI) - Mexico


Paloma Merodio Gómez Vice President

November 28, 2022

#### Mexico's Experience with Environmental Accounting



First pilot study in the world



2007-2009

**Accounts:** 

- Water
- Flow of Materials

2012

Participation in the preparation of the SEEA-CF



2013-2015

Reviews
SEEA- EEA

2017-2021

NCAVES Projects





# NATURAL CAPITAL ACCOUNTING AND VALUATION OF ECOSYSTEM SERVICES (NCAVES)


#### Capital Natural







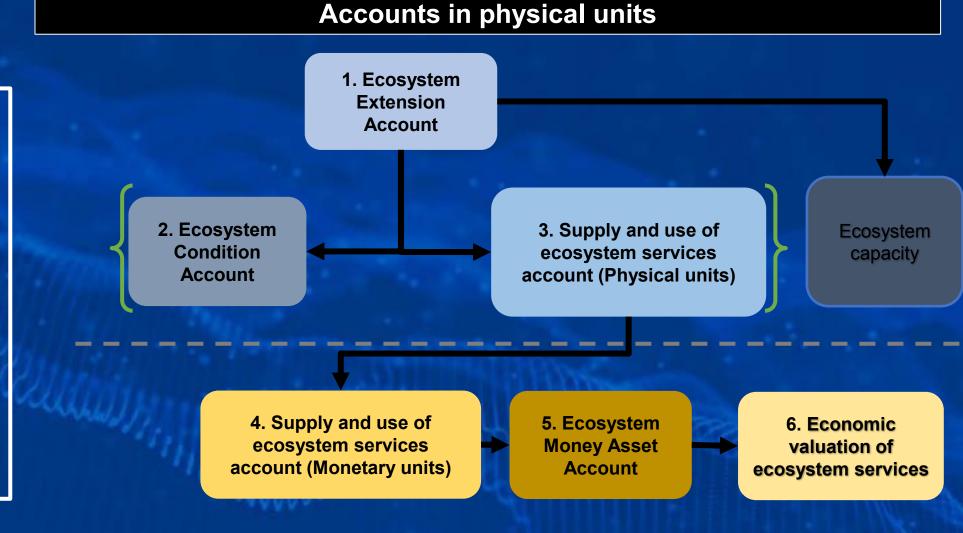
#### **Ecosystem Services**





SEEA-EA Methodology

## Sequence of the Accounts of the **Ecosystems** -Mx



**Accounts in monetary units** 


#### **Extension Accounts**

The ecosystems with the greatest extension in the total national territory are:

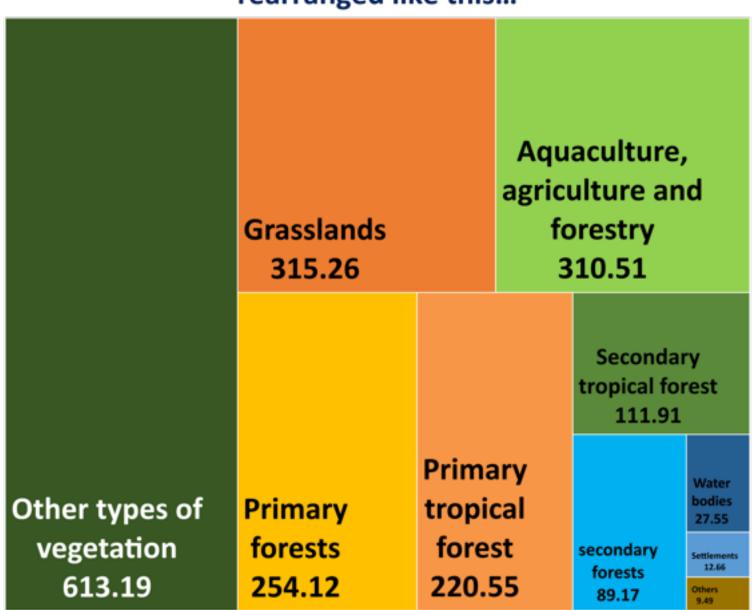
- Non-woody xeric scrub (19%)
- Grassland (16%)
- Woody xeric scrub (10%)
- Deciduous forest (9%)
- Coniferous forest (9%)
- Oak forest (8%)
- Evergreen forest (5%)
- Annual agriculture (16%)
- Others (8%)



### **Ecosystems in the real world look** like this



## ...Thanks to accounting principles, they can be rearranged like this...



Montes Azules y Marqués de Comillas México

> The Mexico Geospatial Data Cube allows us to see the effectiveness of establishing protected natural areas for the conservation of ecosystems such as Montes Azules, Chiapas.

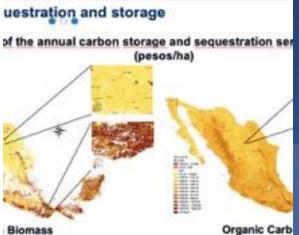


#### Infrastructure - La Yesca Water Dam

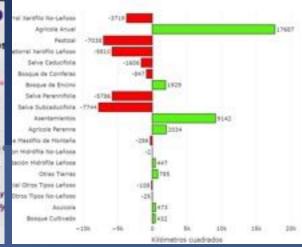
The Data Cube allows us to see the creation of infrastructure and how it modifies the landscape, such as the La Yesca water dam, in the states of Nayarit and Jalisco, Mexico.

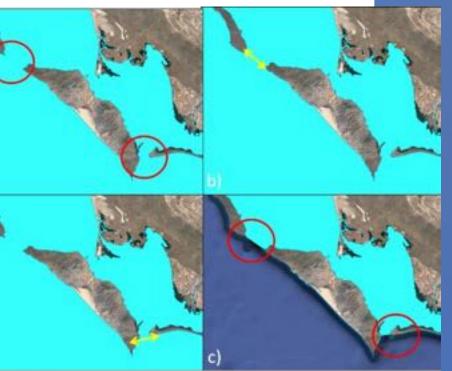


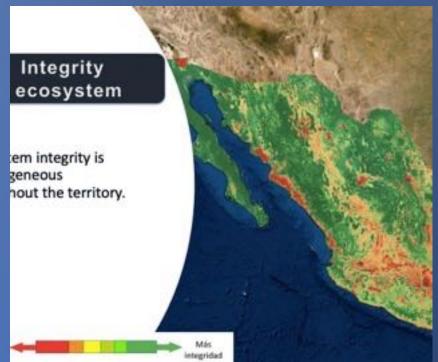















#### THANK YOU

Paloma Merodio Gómez Vice President

paloma.merodio@inegi.org.mx

#### Conociendo México

800 111 46 34 www.inegi.org.mx atencion.usuarios@inegi.org.mx









f 🔘 💆 🗖 INEGIInforma